Drain: WESTFILLO FARMS ORMIN Drain #: Z07
Improvement/Arm: GREYHOWO PASS AND VILLAGE ENTRYSION
Operator: JDH Date: 6-23-09
Drain Classification: Urban/Rural Year Installed: 1978

#### **GIS Drain Input Checklist**

- Pull Source Documents for Scanning
  Digitize & Attribute Tile Drains
  Digitize & Attribute Storm Drains
  Digitize & Attribute SSD
- Digitize & Attribute Open Ditch
- Stamp Plans
- Sum drain lengths & Validate
- Enter Improvements into Posse
- Enter Drain Age into Posse
- Sum drain length for Watershed in Posse
- Check Database entries for errors

## Gasb 34 Footages for Historical Cost Drain Length Log

Drain-Improvement: WESTEFELD FARMS DRAWN GREYWOUND POST AND VILLIER EXTENSION

		Length	Length	Length	#### App	lleapies a
rain Type:	Size:	Length Swelling	(DB Query)	Reconcile	Price:	Cost:
	214	4/'	41'	ø		
	244	1131	113'	Ø		
	30"	3621	362'	Ø		
	424	734'	734'	8		
	484	88'	881	ø		
CMP	604	Zo'	261	15		
Box	604	220'	Z20°	ø		
OPENDITCH	,	963'	9631	Ø		
					e e	
	Sum:	2541'	254/	_8		
nal Report:						
omments:						
					<del></del>	<u></u>





Henton C. Ward, Surveyor Phone (317) 776-8495 Fax (317) 776-9628

Suite 146 One Hamilton County Square Noblesville, Indiana 46060=2230

To: Hamilton County Drainage Board

May 19, 2000

Re: Westfield Farms Drain

Attached is a petition and plans for the proposed extension of the Westfield Farms Drain through Countryside Section 4. The extension is being proposed by the Skinner & Broadbent Company. The proposal is to extend the Westfield Farms, Shadow Lakes and Beacon Pointe Drains across the Greyhound Pass Retail Center development to the south side of 146th Street.

The plan will consist of the following:

21" RCP 41 ft 30" RCP 362 ft 48" RCP 88 ft
24" RCP 113 ft 42" RCP 734 ft 60" CMP w/27" orifice 20 ft
5 ft Box Culvert w/66" CMP Extension 220 ft
Open Drain 963 ft

The total length of new drain shall be 2,541 feet. This proposal will add an additional 2,541 feet to the drains total length.

The open drain portion is between the existing lake outfall from Shadow Lakes and structure 43A, 43A and 43, between structures in pond "A", between structures 38 and 22 in pond "A", between structure 28 to 60" CMP w/27" orifice on the west side of US 31, between 60" CMP and 5 feet box culvert under US 31 and between the box culvert on east side of US 31 to the north side of 146th Street (48" RCP).

The detention areas pond "A", pond "B" and ditch "A" or the 6" underdrain located under ditch "A" are to be considered part of the regulated drain. The maintenance of these detention areas will be the responsibility of the development's owner. This proposal will extend the Westfield Farms Drain to the south side of 146th Street. However, the Drainage Board will retain jurisdiction for ensuring the storage volume for which the detention areas were designed will be retained. Thereby, allowing no fill or easement encroachments.

The cost of the extension across the development is to be paid by Skinner & Broadbent. Because the project is to be paid by the petitioner and is within the boundaries of the petitioner's property, the project falls under the requirements as set out in IC 36-9-27-Bib.cbpy is fibhere achieved in the ability of the control of the contro

The petitioner has provided the surety as follows:

Name of Bonding Co.:_	NBD
Bond Number:	82000953 (HCDB-L980010)
Bond Date:	February 3, 1998
Bond Amount:	\$63,000.00
Bond Term (1 vr max)	·August 3 1998

I recommend approval by the Board at this time.

Kenton C. Ward

JLL/kkw Hamilton County Surveyor

NBD Bank, N.A. c/o The First National Bank of Chicago Global Trade Services - Indiana, Mail Suite 0742 Chicago, Illinois 60670-0742 U.S.A.

Tel: (312) 954-1969

Swift Address; NBDDUS44-Fax: (312) 954-1964

HCDB-L980010

STANDBY CREDIT

DATE: FEBRUARY 3, 1998

HAMILTON COUNTY COMMISSIONERS
HAMILTON COUNTY GOVERNMENT CENTER
1 HAMILTON COUNTY SQUARE
NOBLESVILLE, INDIANA 46060

DRAFTS DRAWN MUST BE MARKED: WITH OUR REF NO: 82000953 OPENER'S REFERENCE NO: 82000953

LADIES/GENTLEMEN:

BY THE ORDER OF:

GEORGE & MARY BROADBENT AND SKINNER & BROADBENT CONSTRUCTION CO., LLC 201 N. ILLINOIS ST., 23RD FLOOR INDIANAPOLIS, IN 46204

WE HEREBY ISSUE IN YOUR FAVOR OUR IRREVOCABLE CREDIT NO: 82000953 FOR THE ACCOUNT OF GEORGE & MARY BROADBENT AND SKINNER & BROADBENT CONSTRUCTION CO., LLC, FOR AN AMOUNT OR AMOUNTS NOT TO EXCEED IN THE AGGREGATE US DOLLARS 63,000.00 (SIXTY THREE THOUSAND AND NO/100 US DOLLARS) AVAILABLE BY YOUR DRAFTS AT SIGHT ON NBD BANK, N.A. C/O FIRST NATIONAL BANK OF CHICAGO, CHICAGO, ILL. EFFECTIVE FEBRUARY 3, 1998 AND EXPIRING AT OUR OFFICE ON AUGUST 3, 1998.

FUNDS UNDER THIS CREDIT ARE AVAILABLE AGAINST YOUR DRAFT(S) MENTIONING OUR CREDIT NUMBER.

THE BELOW-MENTIONED DOCUMENTS MUST BE PRESENTED AT SIGHT ON OR BEFORE THE EXPIRY DATE ON THIS INSTRUMENT IN ACCORDANCE WITH THE TERMS AND CONDITIONS OF THIS LETTER OF CREDIT.

YOUR SIGNED, NOTARIZED STATEMENT READING AS FOLLOWS:
"GEORGE P. & MARY BROADBENT AND THE SKINNER & BROADBENT CONSTRUCTION
CO., LLC HAVE FAILED TO FULFILL THEIR OBLIGATIONS TO COMPLETE OFFSITE
DRAINAGE THROUGH GREYHOUND PLAZA SHOPPING CENTER FOR THE DRAINAGE
SYSTEM KNOWN AS 'GREYHOUND PASS REGULATED DRAIN'." WEXTERN DRAIN'

WE ENGAGE WITH YOU THAT DRAFTS DRAWN UNDER AND IN CONFORMITY WITH THE TERMS OF THIS CREDIT WILL BE DULY HONORED ON PRESENTATION IF PRESENTED TO: NBD BANK, NA., C/O THE FIRST NATIONAL BANK OF CHICAGO, ATTN: GLOBAL TRADE SERVICE DEPT.-INDIANA, ONE FIRST NATIONAL PLAZA, SUITE 0742, CHICAGO, ILLINOIS 60670-0742 ON OR BEFORE THE EXPIRY DATE. THE ORIGINAL LETTER OF CREDIT MUST ACCOMPANY THE DOCUMENTS REQUIRED UNDER THIS CREDIT.

(CONTINUESCopy is from the Digital Archive of the Hamiltop Agenty Surveyor's Office; Noblesville, In 46060

#### CERTIFICATE OF COMPLETION AND COMPLIANCE

To: Hamilton County Surveyor Re: WESTFIELD FARMS DRAIN - GREYHOUND PASS ARM AND YILLAGE PLAZA DRAIN I hereby certify that: 1. I am a Registered Land Surveyor or Engineer in the State of Indiana. 2. I am familiar with the plans and specifications for the above referenced subdivision. 3. I have personally observed and supervised the completion of the drainage facilities for the above referenced subdivision. 4. The drainage facilities within the above referenced subdivision to the best of my knowledge, information and belief have been installed and completed in comformity with all plans and specifications. Type or Print Name: EFFREY AMERICAN CONSULTING Business Address: 4165 MILLERSVILLE ROAD IND'PLS IN 46205 Telephone Number: (317) 547-5580 **SEAL** INDIANA REGISTRATION NUMBER 9300391

FEB 22 2000

OFFICE OF HAMILTON COUNTY SURVEYOR

This copy is from the Digital Archive of the Hamilton County Surveyore Office; Noblewille, In Addition County Surveyore



Kenton C. Ward, Surveyor Phone (317) 776-8495 Fax (317) 776-9628

Suite 188 One Hamilton County Square Noblesville, Indiana 46060-2230

To: Hamilton County Drainage Board

November 1, 2000

Re: Westfield Farms Drain: Greyhound Pass And Village Extension

Attached are as-builts, certificate of completion & compliance, and other information for Greyhound Pass & Village Extension of the Westfield Farms Drain. An inspection of the drainage facilities for this section has been made and the facilities were found to be complete and acceptable.

During construction, changes there were no significant changes made to the drainage plans submitted with my report for this drain dated May 19, 2000.

Therefore, the length of the drain remains at 2541 feet.

The non-enforcement was approved by the Board at its meeting on October 23, 2000 and recorded under instrument #2000-0054657.

The bond or letter of credit from NBD Bank, number 82000953; in the amount of \$63,000.00; was released October 23, 2000.

I recommend the Board approve the drain's construction as complete and acceptable.

Sincerely,

Kenton C. Ward,

Hamilton County Surveyor

KCW/slm

#### Asbuilt Structures

American Consulting Engineers, Inc

**Project:** WESTFIELD FARMS-GRAYHOUND PASS & VILLAGE PLAZA EXT.

T.C.:	I.E.:	Pipe:	Length:	Original Plans:	Difference:
<u> </u>	837.18	<u> </u>		Γ	<u> </u>
			300		<del> </del>
					<u> </u>
			222		
	837.79	30	- 20		
841.35					<del> </del>
846.56	838.56	30	42		<del></del>
	836.07				<del> </del>
	835.75	24	113		<del> </del>
	835.46				
846.75	834.05	21	41		
846.75	831.95				
846.89	831.34	42	165		
846.89	829.94	,			
842.64	829.78	42	164		
842.64	829.78				
842.13	828.88	42	150	<del></del>	
842.13	828.88			<del></del>	
843	828.67	42	33		
					<del></del>
41					T
_355	362'				<del></del>
734				Other Drain:	
88			ŀ		20
					220
				OPEN DITCH	963
	846.6 846.6 846.6 841.35 846.56 846.75 846.89 846.89 842.64 842.13 843 41 113 355 734	837.18 846.6 836.85 846.6 836.82 838.43 837.79 841.35 838.52 846.56 838.56 836.07 835.75 835.46 846.75 831.95 846.89 831.34 846.89 829.94 842.64 829.78 842.64 829.78 842.13 828.88 842.13 828.88 843 828.67	846.6       836.85       30         846.6       836.82       42         838.43       837.79       30         841.35       838.52       38.56         846.56       838.56       30         835.75       24         835.46       834.05       21         846.75       831.95         846.89       831.34       42         846.89       829.94         842.64       829.78       42         842.13       828.88       42         842.13       828.88       42         843       828.67       42         41       113       355         734       734	846.6       836.85       30       300         846.6       836.82       42       222         838.43       837.79       30       20         841.35       838.52       30       42         846.56       838.56       30       42         835.75       24       113         835.46       31.95       41       41         846.75       831.95       42       165         846.89       831.34       42       165         846.89       829.94       42       164         842.64       829.78       42       164         842.13       828.88       42       150         842.13       828.88       42       150         842.13       828.88       42       33	837.18

**Total Length of Drain:** 2541

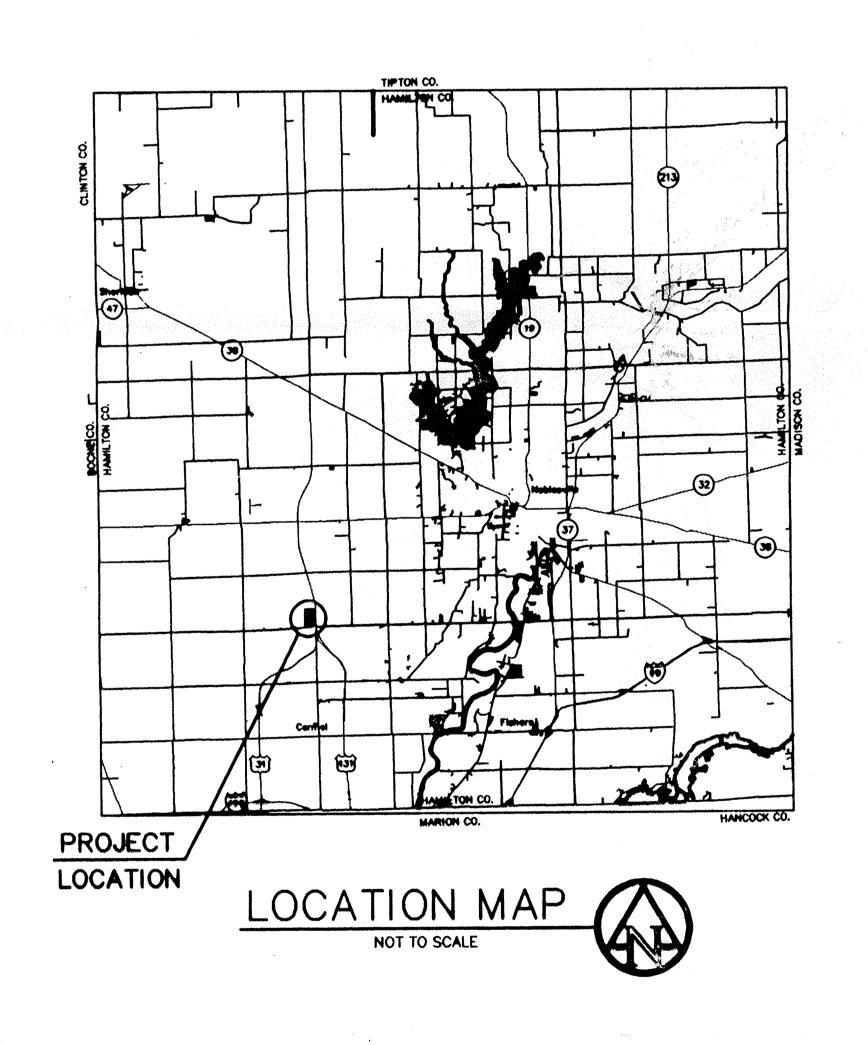
# AS-BUILT DRAWINGS

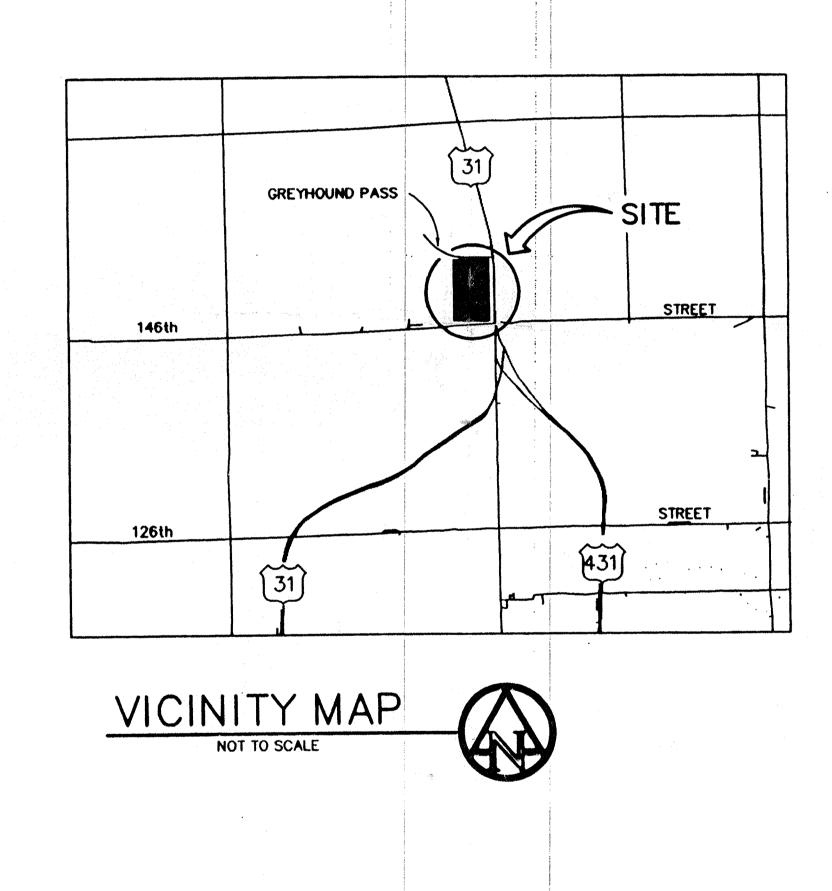
FOR

WESTFIELD FARMS DRAIN - GREYHOUND PASS ARM

AND

VILLAGE PLAZA DRAIN
US 31 AND GREYHOUND PASS
WESTFIELD, INDIANA





	INDEX
DESCRIPTION	SHEET No.
TITLE SHEET	CO CO
OVERALL PLAN	
REGULATED DRAIN PROFILE	C6
REGULATED DRAIN PROFILE	C6A
REGULATED DRAIN PROFILE	
REGULATED DRAIN PROFILE	C16

AS BUILT DATE: 10/19/99
ADD STORM SEWER ON WESTERN PROPERTY LINE - 1/25/2000
ADD BEACON POINTE AND SHADOW LAKES OUTLET PIPES - 2/15/2000

PLANS PREPARED FOR:


Skinnera
Broadbent
Company Inc.

Developers of inciencepolis, (317)

Developers of Investment Pleal Estate 201 North Illinois Street, 23rd Floor Indianapolis, Indiana 46204—1901 (317) 237—2900


PLANS PREPARED BY:



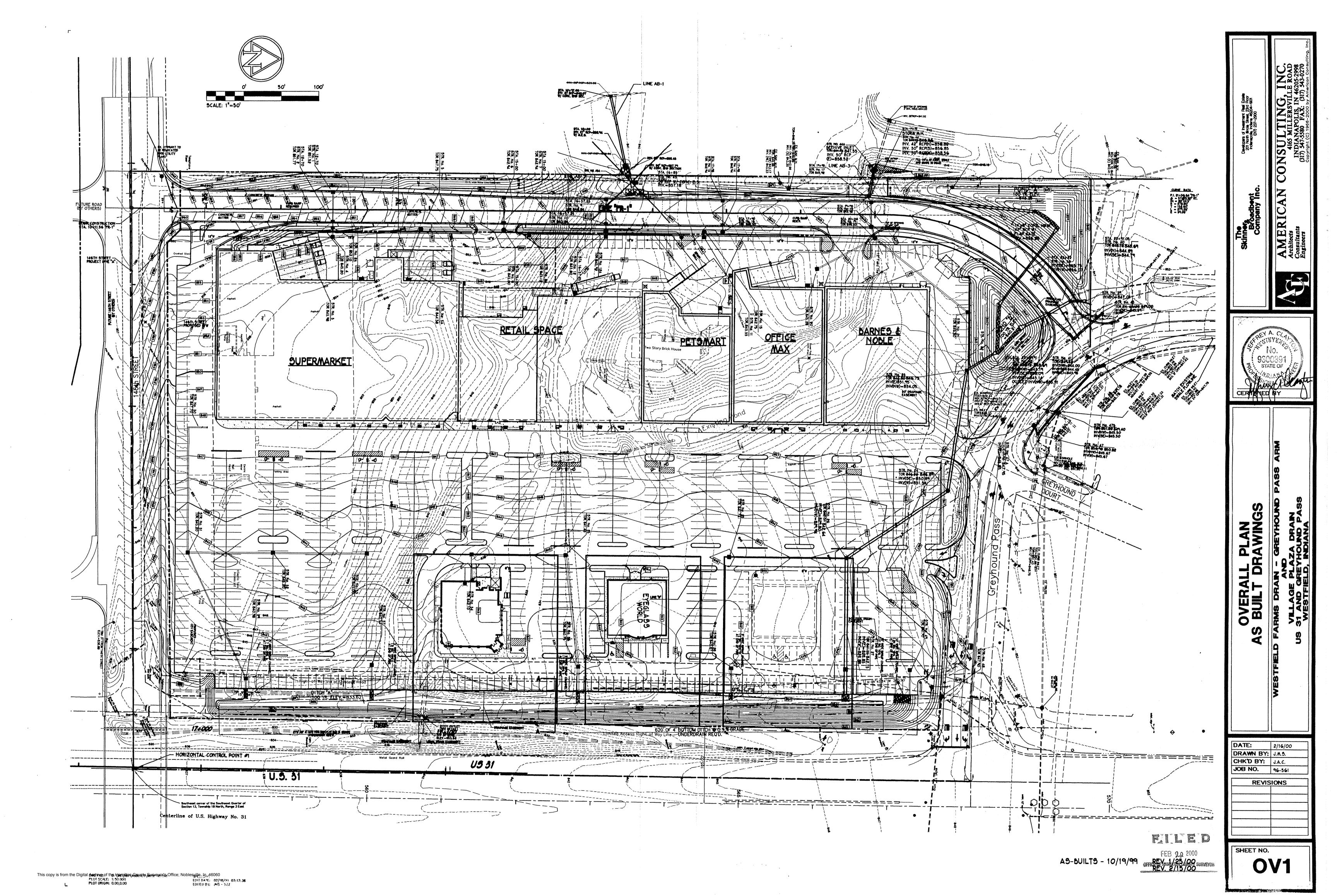


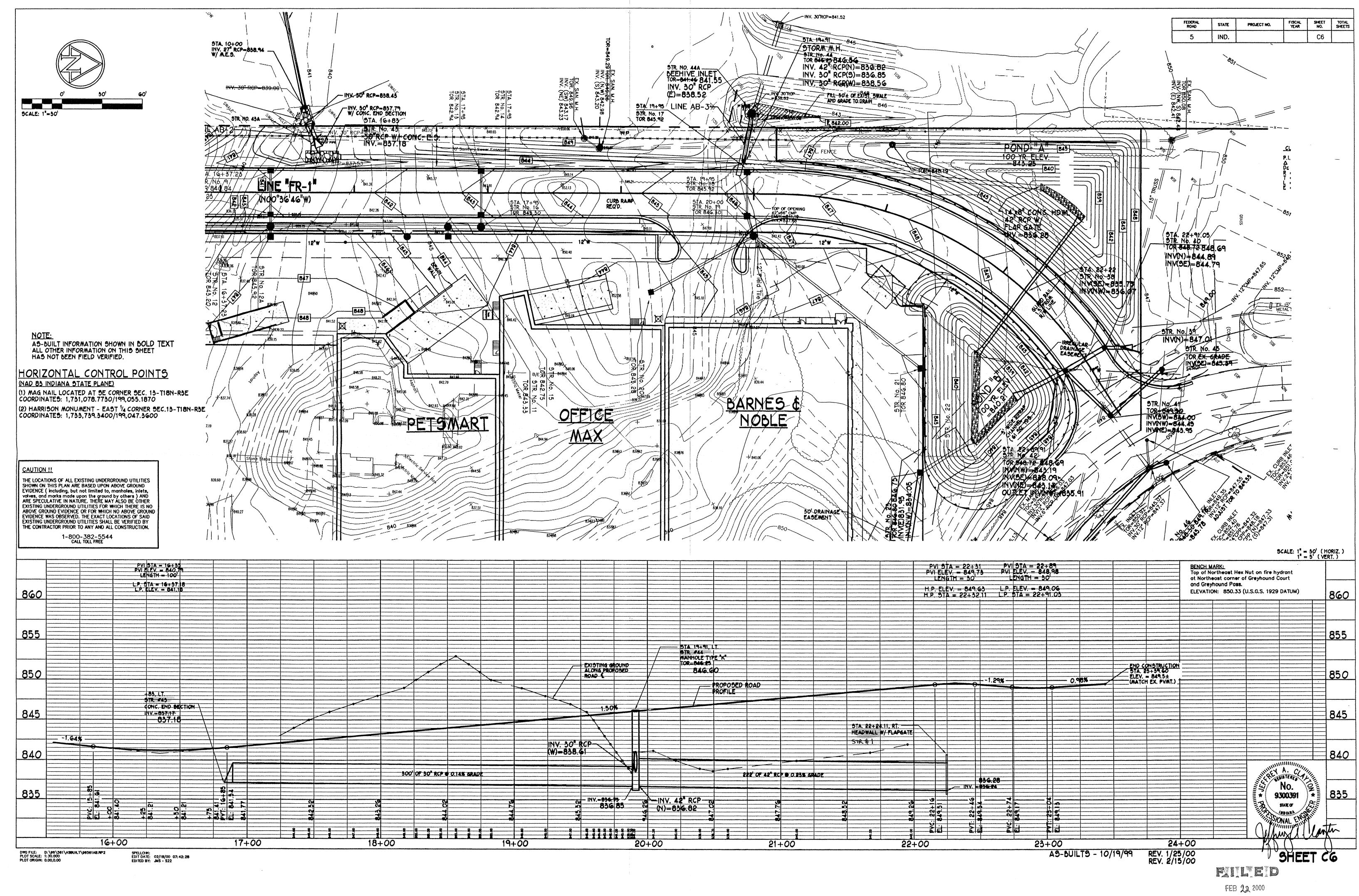
FEB 22 2000

OFFICE OF HAMILION COUNTY SUBVEYOR

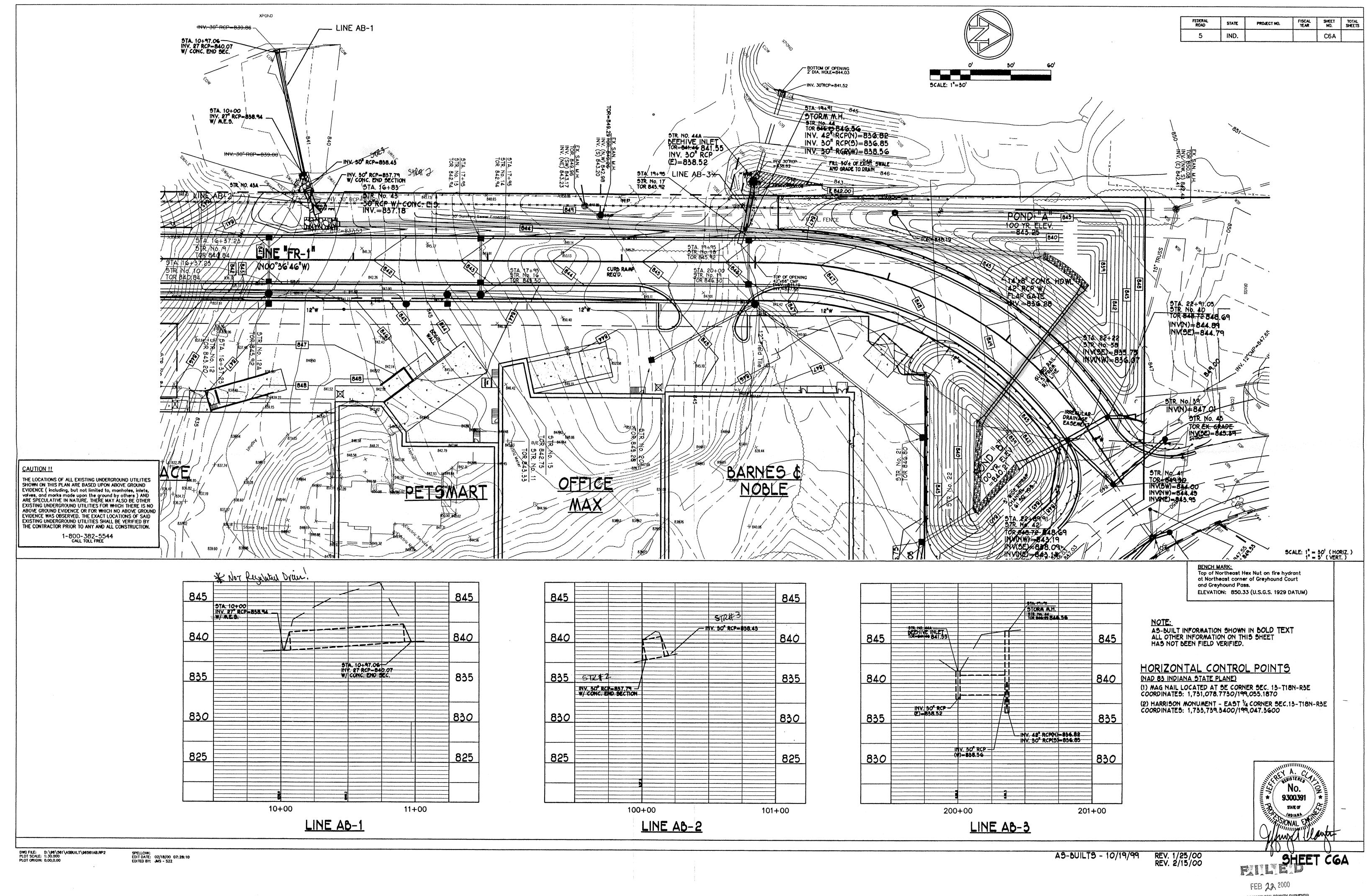




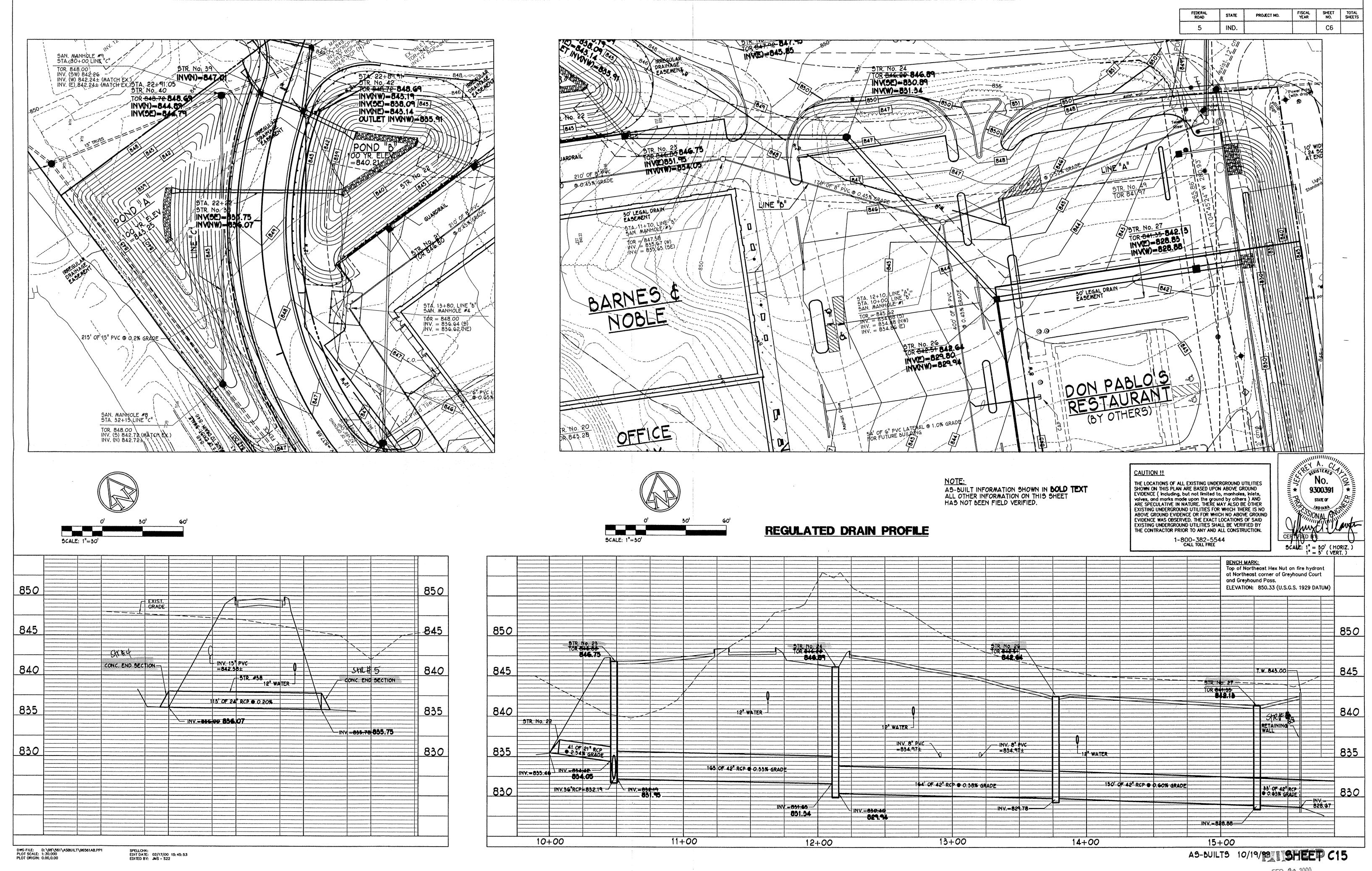




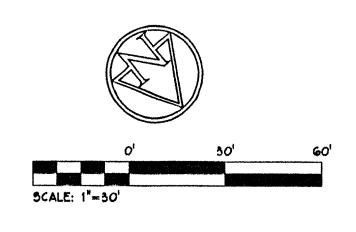
OFFICE OF HAMILTON COUNTY SURVEYOR

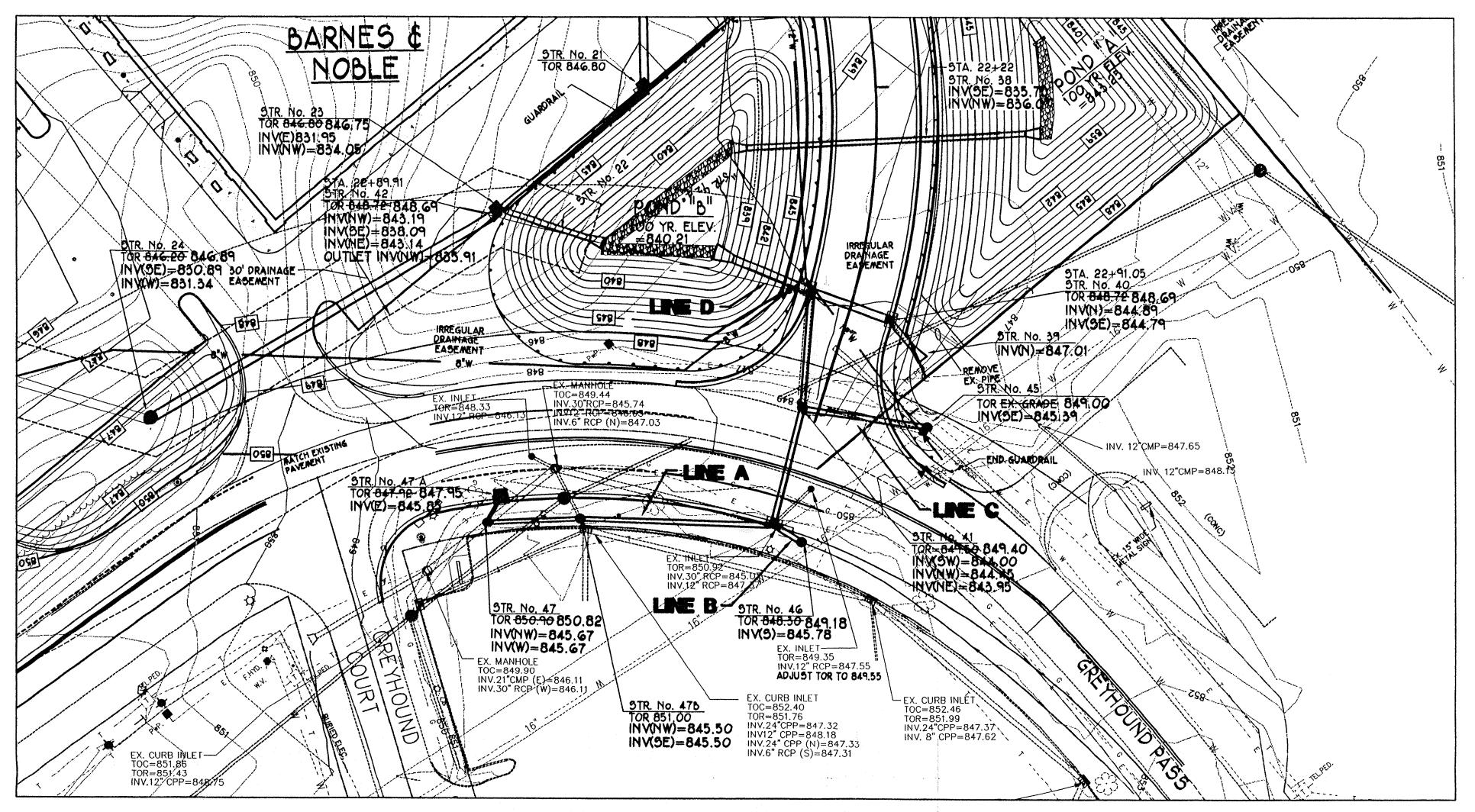


OFFICE OF HAMILTON COUNTY SURVEYOR



FEDERAL ROAD	STATE	PROJECT NO.	FISCAL YEAR	SHEET NO.	TOTAL SHEETS
5	IND.			C6	






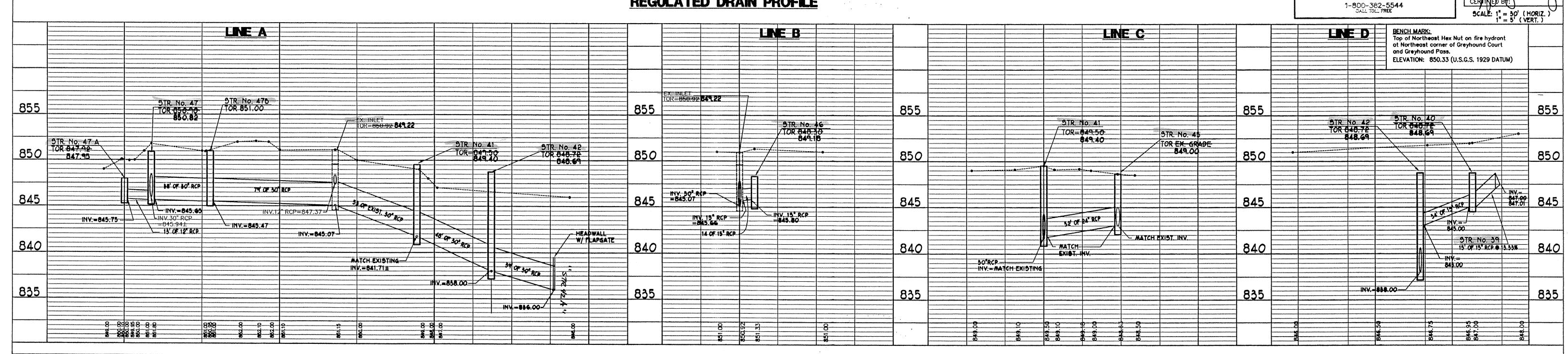
NOTE:
AS-BUILT INFORMATION SHOWN IN BOLD TEXT
ALL OTHER INFORMATION ON THIS SHEET
HAS NOT BEEN FIELD VERIFIED.

HORIZONTAL CONTROL POINTS (NAD 83 INDIANA STATE PLANE) (1) MAG NAIL LOCATED AT SE CORNER SEC. 13-T18N-R3E COORDINATES: 1,731,078.7730/199,055.1870 (2) HARRISON MONUMENT - EAST 1/4 CORNER SEC.13-T18N-R3E COORDINATES: 1,733,739.3400/199,047.3600

CAUTION !! THE LOCATIONS OF ALL EXISTING UNDERGROUND UTILITIES SHOWN ON THIS PLAN ARE BASED UPON ABOVE GROUND EVIDENCE (including, but not limited to, monholes, inlets, volves, and marks made upon the ground by others) AND ARE SPECULATIVE IN NATURE. THERE MAY ALSO BE OTHER EXISTING UNDERGROUND UTILITIES FOR WHICH THERE IS NO ABOVE GROUND EVIDENCE OR FOR WHICH NO ABOVE GROUND EVIDENCE WAS OBSERVED. THE EXACT LOCATIONS OF SAID EXISTING UNDERGROUND UTILITIES SHALL BE VERWED BY THE CONTRACTOR PRIOR TO AMY AND ALL CONSTRUCTION.



### REGULATED DRAIN PROFILE



DWG FILE: D:\96\561\ASBUILT\96561AB.PP2 PLOT \$CALE: 1:30.000 PLOT ORIGIN: 0.00,0.00

SPELLCHK: EDIT DATE: 02/18/00 07:52:31 EDITED BY: JMS - S22

A5-BUILTS 10/19/99 SHEET C16